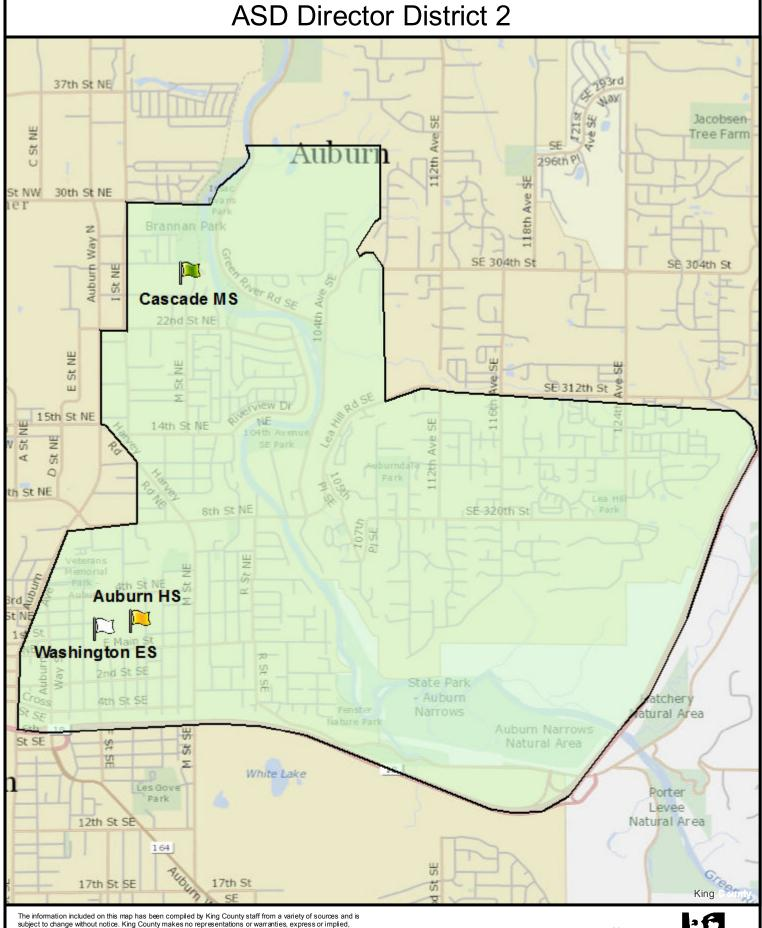
ASD Director District 1 SHE PO s 277th St Lake Rd SE 281st St SE 284th 44th St Military Rd arm s zasth st S 296th のは日 5/298th St SE 304th St 304th St Dolloff Steel SE 312th Lake Park 14th Evergreen Heights ES st 8th St NE SE 320th St \$ 320th St NE St E Main St West Auburn State Park HS - Auburn 4th S St SE Narrows North Lake Auburn Narro Natural Area White Lake 12th St SE 18 | ts as 17th St SE Rd SW Lake Geneva Military 21st St SE Killarney 29th St SE Algona Auburn Game Game Farm Farm Park \$ Booth St Wild erness Park 37th 55 **Eivemile** Auburn Alpac ES Trout Lake 53rd St SE Jovita King

The information included on this map has been compiled by King County staff from a variety of sources and is subject to change without notice. King County makes no representations or warranties, express or implied, as to accuracy, completeness, itenliness, or rights to the use of such information. This document is not intended for use as a survey product. King County shall not be liable for any general, special, indired, indidental, or consequential damages including, but not limited to, lost revenues or lost profits resulting from the use or misuse of the information contained on this map. Any sale of this map or information on this map is prohibited except by written permission of King County.

Date: 5/11/2022 Notes:







The information included on this map has been compiled by King County staff from a variety of sources and is subject to change without notice. King County makes no representations or warranties, express or implied, as to accuracy, completeness, timeliness, or rights to the use of such information. This document is not intended for use as a survey product. King County shall not be liable for any general, special, indirect, incidental, or consequential damages induding, but not limited to, but revenues or lost profits resulting from the use or misuse of the information contained on this map. Any sale of this map or information on this map is prohibited except by written permission of King County.

Date: 5/11/2022 Notes:

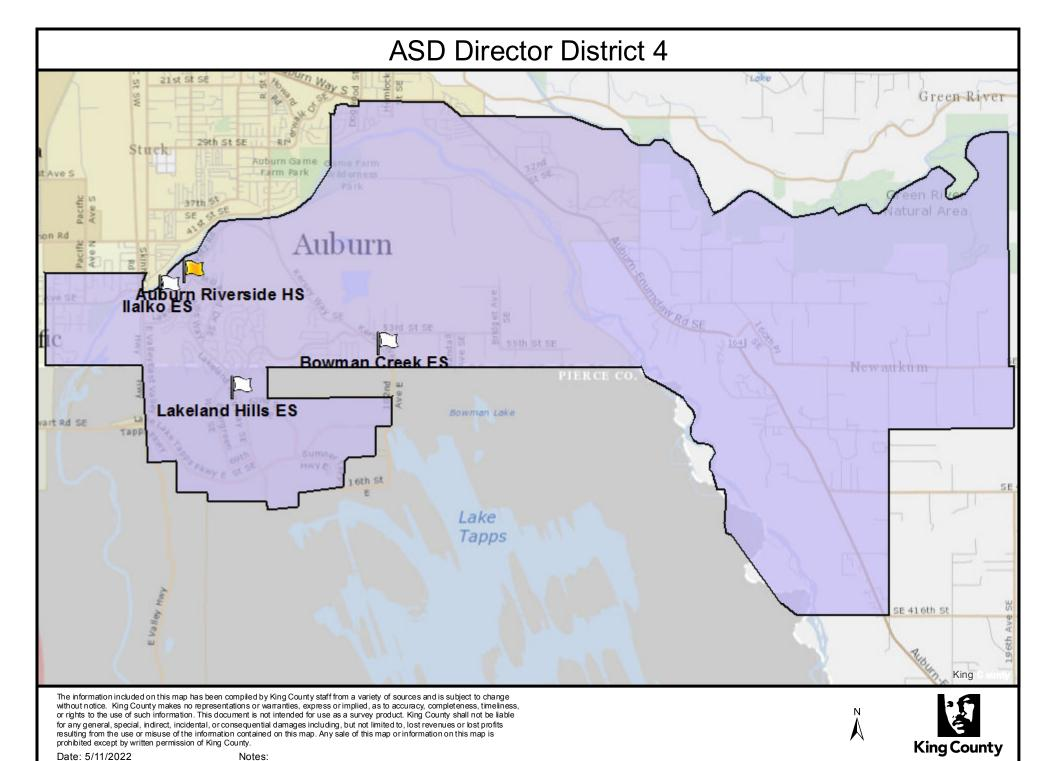


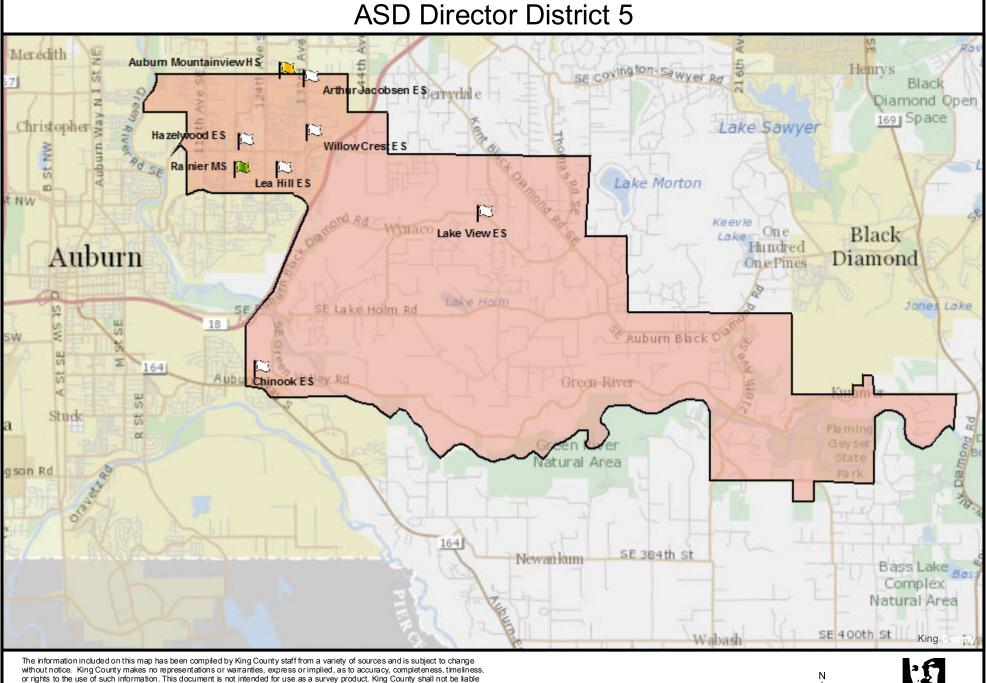
ASD Director District 3 4th St NE 3rd 3rd St NW St NE 1st St E Main St Way S D St 2nd St SE SE State Park ts Cross - Auburn 4th St SE St SE Fenster Narrows Natur Nature Park Auburn Narrows Natural Area Auburn Terminal Park ES Natur n St SW Park C St SW SE 17th St SE ts Olympic MS Chinook ES Pioneer ES 29th St SE Stu ame Farm Wildern ess Park me Farm Iderness Gildo Rey ES 37th St SE 15 Mt. Baker MS SE tr × gner Park MIII Pond Lakeland Hills Way King

The information included on this map has been compiled by King County staff from a variety of sources and is subject to change without notice. King County makes no representations or warranties, express or implied, as to accuracy, completeness, timeliness, or rights to the use of such information. This document is not intended for use as a survey product. King County shall not be liable for any general, special, indirect, incidental, or consequential damages induding, but not limited to, but revenues or lost profits resulting from the use or misuse of the information contained on this map. Any sale of this map or information on this map is prohibited except by written permission of King County.









prohibited except by written permission of King County.

Date: 5/17/2022 Notes:

for any general, special, indirect, incidental, or consequential damages including, but not limited to, lost revenues or lost profits resulting from the use or misuse of the information contained on this map. Any sale of this map or information on this map is

